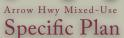
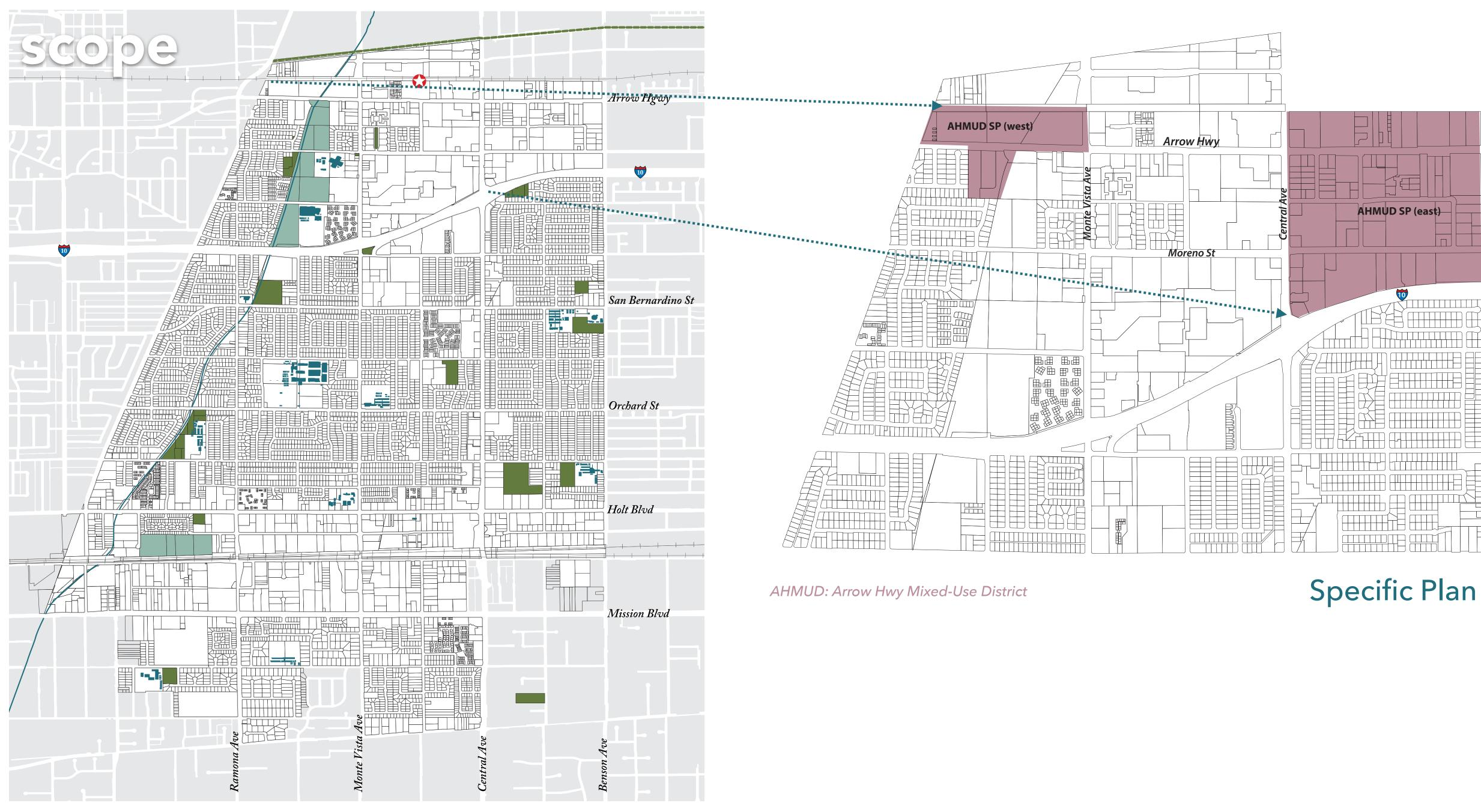



8-22–19 Focus Group Meeting

Monte air

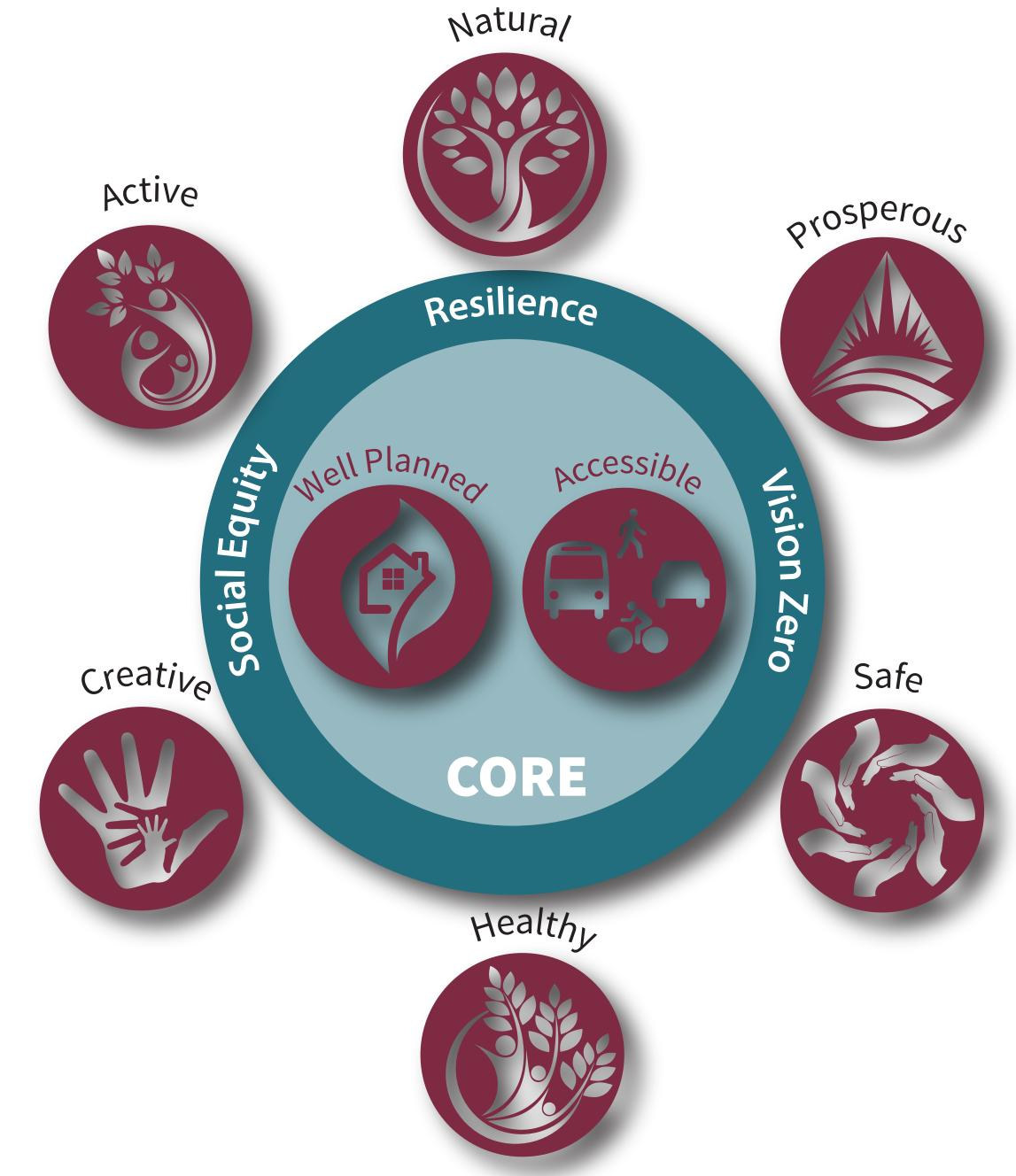


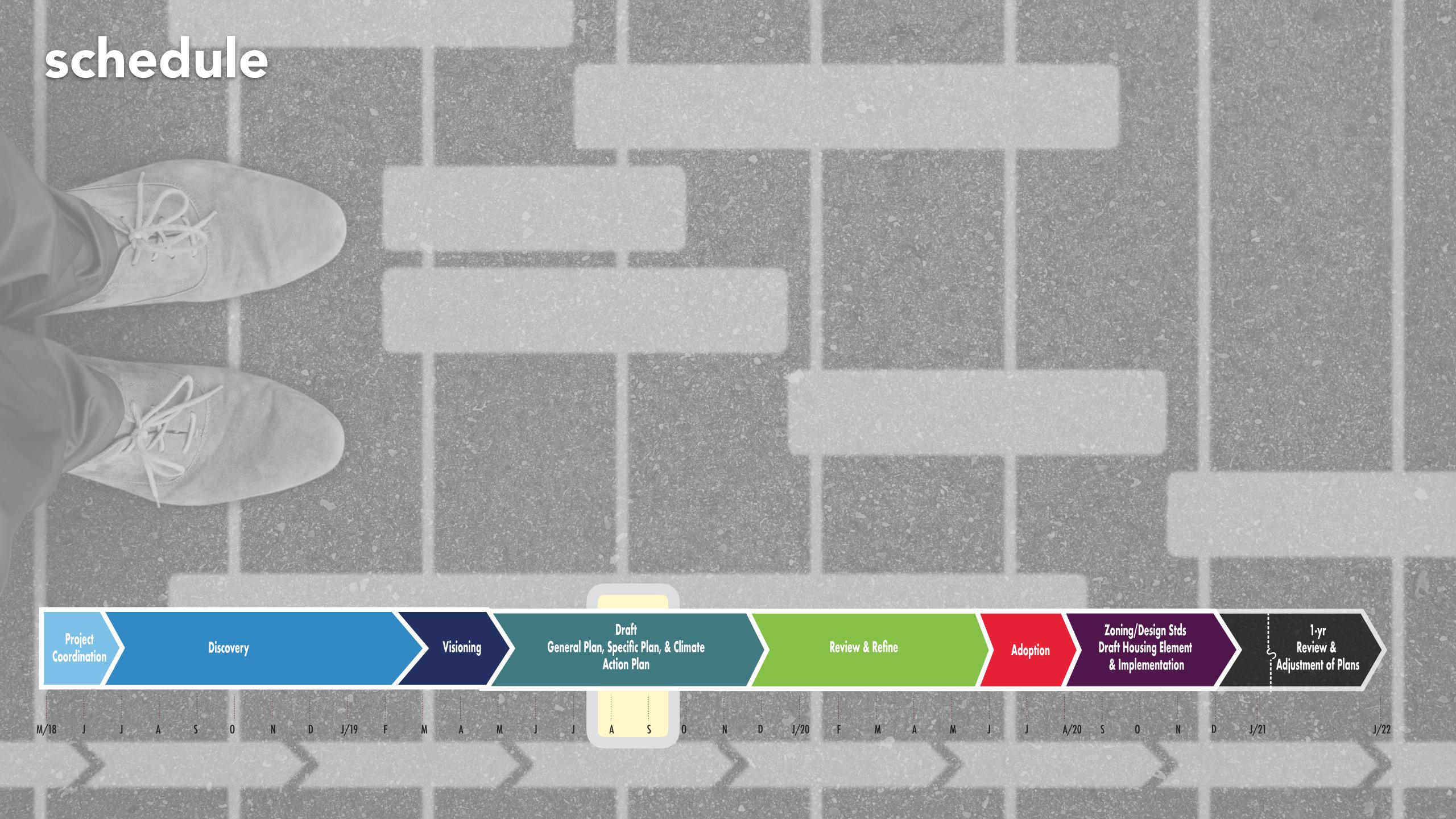


General Plan









Montclair General



Interview Notes

-

C

O

O

as de terioidie

alidad def aite

a polable

Buch

Calling de alla

Ercelente

And the state of t

Ð

P

solution of the solution of th

esta

survey





pipe trails

public transportation rental Lites available more disposal sites (water-goaling) - Educate public - storm drains

- homeless ness @ weler besin reduce runoffs from property

MONTCLAIR General Plan Focus Group Meeting

GP











1-31-19 FG Mtg

Montclair General Plan Update & Arrow Hwy Mixed-Use District Specific Plan



Our Natural, Healthy, & Safe **Community Focus Group Notes**



Arrow Hwy Mixed-Use Specific Plan







17.3. jak

44

63

13

A South

POLICE

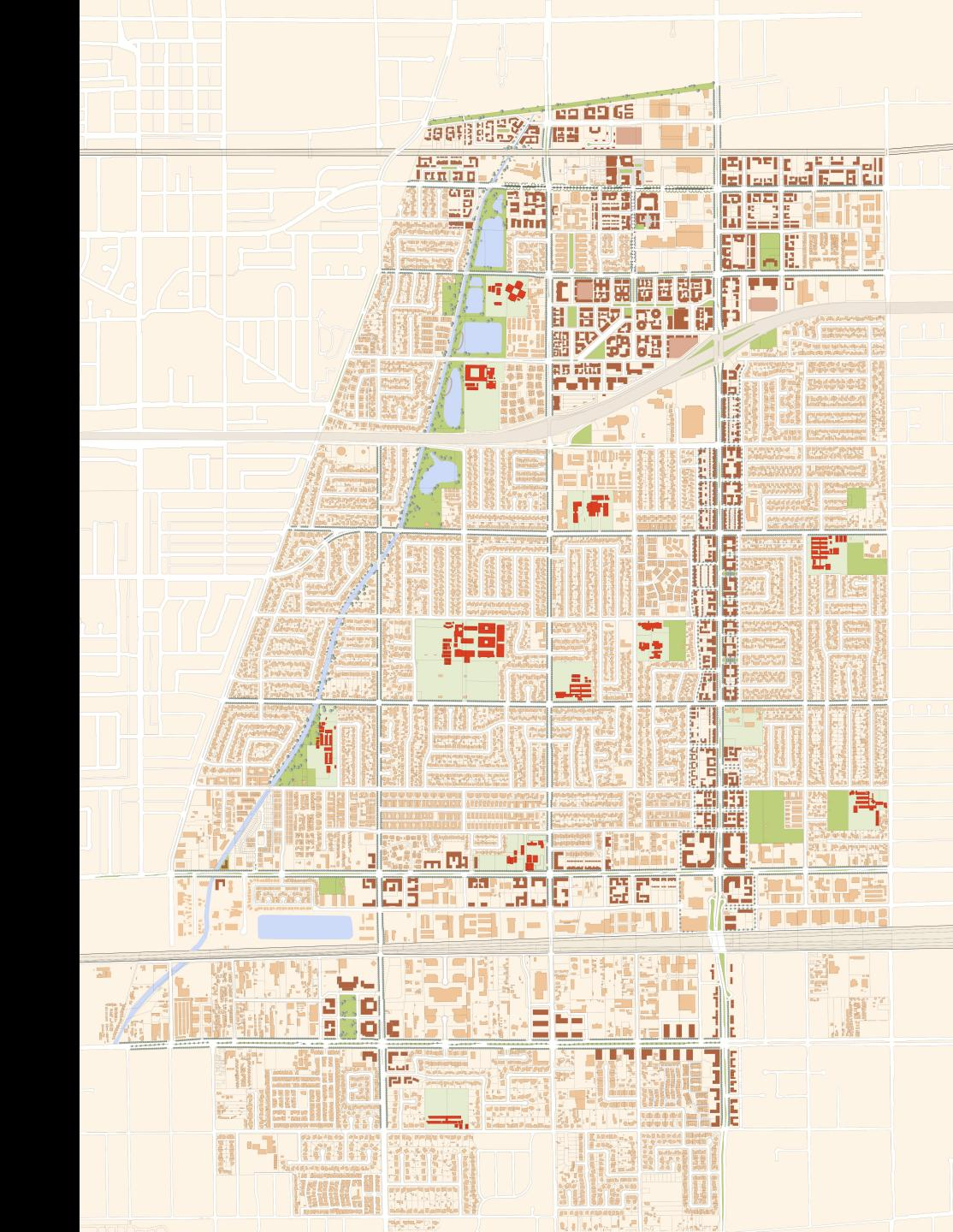




Vision

- Green network
- Streets reimagined
- Great neighborhoods
- TOD Downtown
- Transform mall to town center
- Revive manufacturing







Healthy



Leading Causes of Death in Montclair

2003-04	2005-06	2007-08	2009-10	2011-12	2013-14	2015-16
Diseases of the heart	Diseases of the heart	Diseases of the heart	Diseases of the heart	Malignant neoplasms	Diseases of the heart	Diseases of the heart
Malignant neoplasms	Malignant neoplasms	Malignant neoplasms	Malignant neoplasms	Diseases of the heart	Malignant neoplasms	Malignant neoplasms
Chronic lower respiratory diseases	Alzheimer's disease					
Cerebrovascular diseases	Cerebrovascular diseases	Cerebrovascular diseases	Cerebrovascular diseases	Cerebrovascular diseases	Diabetes mellitus	Chronic lower respiratory diseases
Accidents (unintentional injuries)	Diabetes mellitus	Diabetes mellitus	Accidents (unintentional injuries)	Diabetes mellitus	Cerebrovascular diseases	Diabetes mellitus
		Accidents (unintentional injuries)			Chronic liver disease and cirrhosis	Cerebrovascular diseases

OBESITY 18+

BMI of 30 or higher is considered obese.

CALIFORNIA



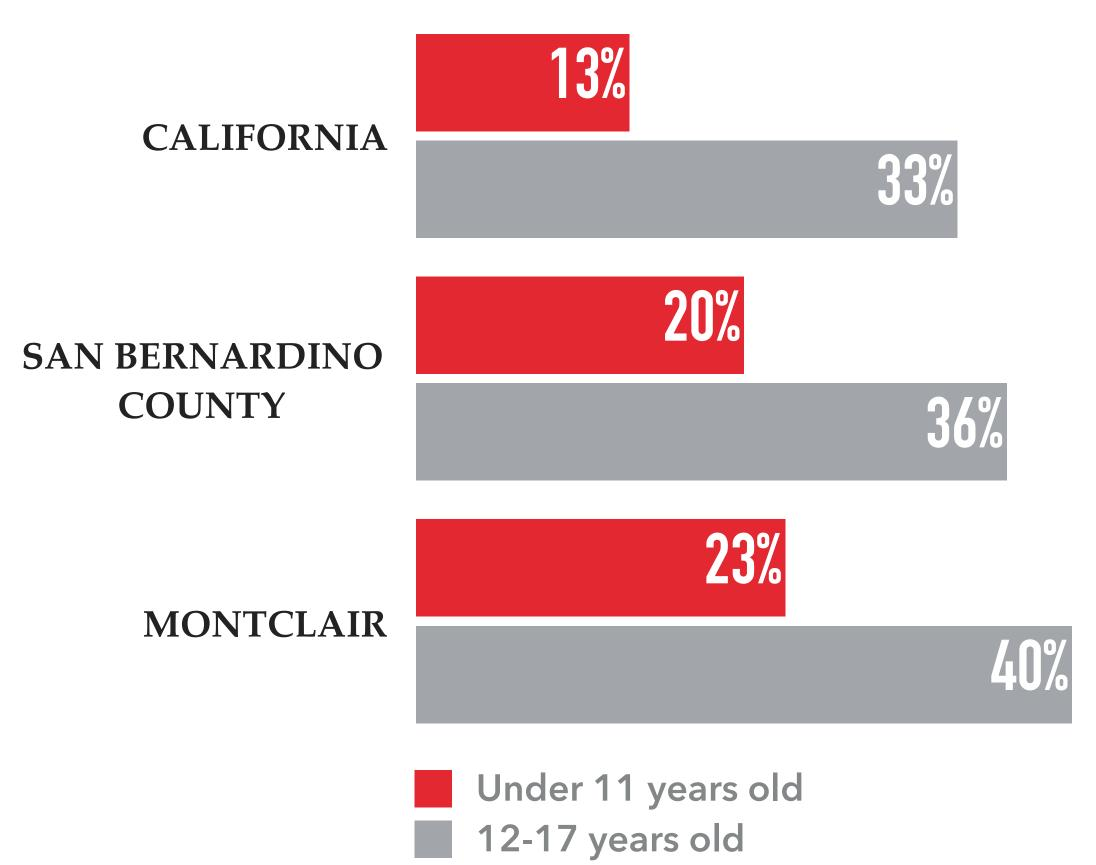
SAN BERNARDINO COUNTY



MONTCLAIR

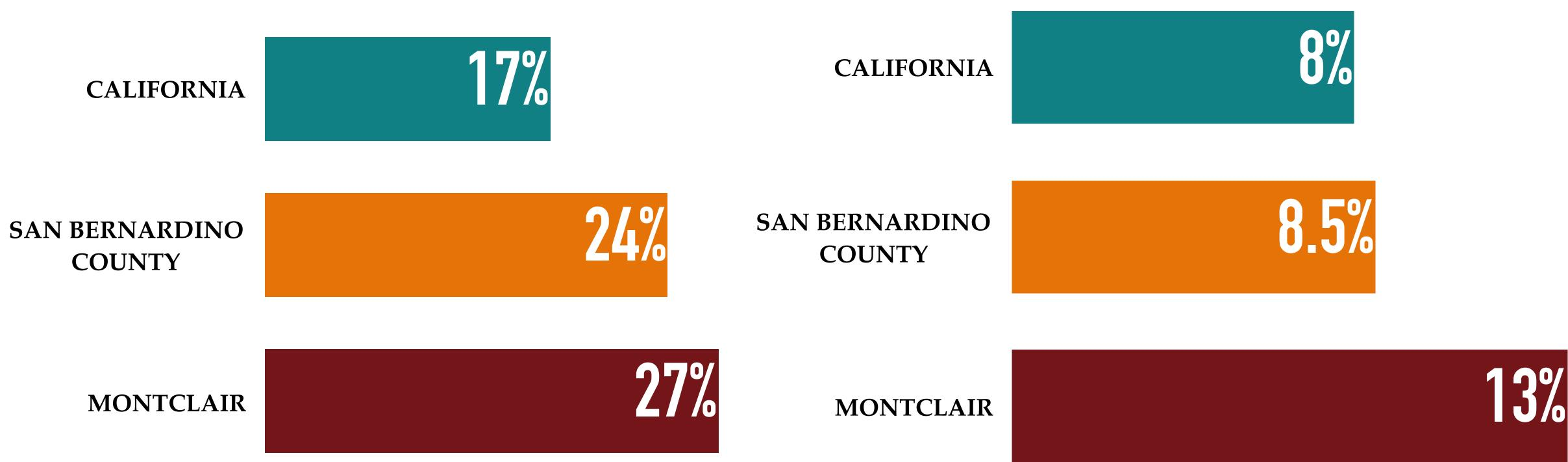


OVERWEIGHT/OBESITY UNDER AGE 17



SOURCE: AskCHIS NE, 2014

SUGARY DRINK CONSUMPTION 1 OR MORE TIMES PER DAY




UNABLE TO AFFORD ENOUGH FOOD

SOURCE: AskCHIS NE, 2014



CURRENTLY UNINSURED 18-64





SAN BERNARDINO COUNTY



MONTCLAIR



VISITED DENTIST IN THE PAST YEAR (AGES 2-11)

CALIFORNIA



SAN BERNARDINO COUNTY





MONTCLAIR **85.3%**

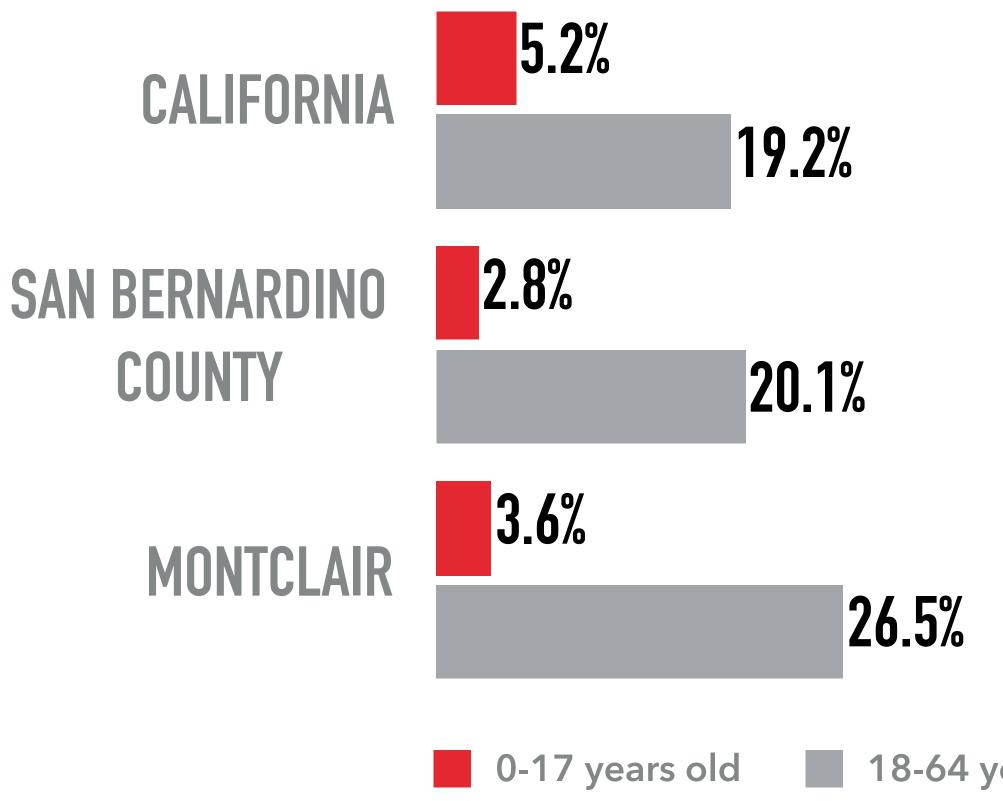


SOURCE: AskCHIS NE, 2014





FAIR OR POOR HEALTH



SOURCE: AskCHIS NE, 2014

18-64 years old





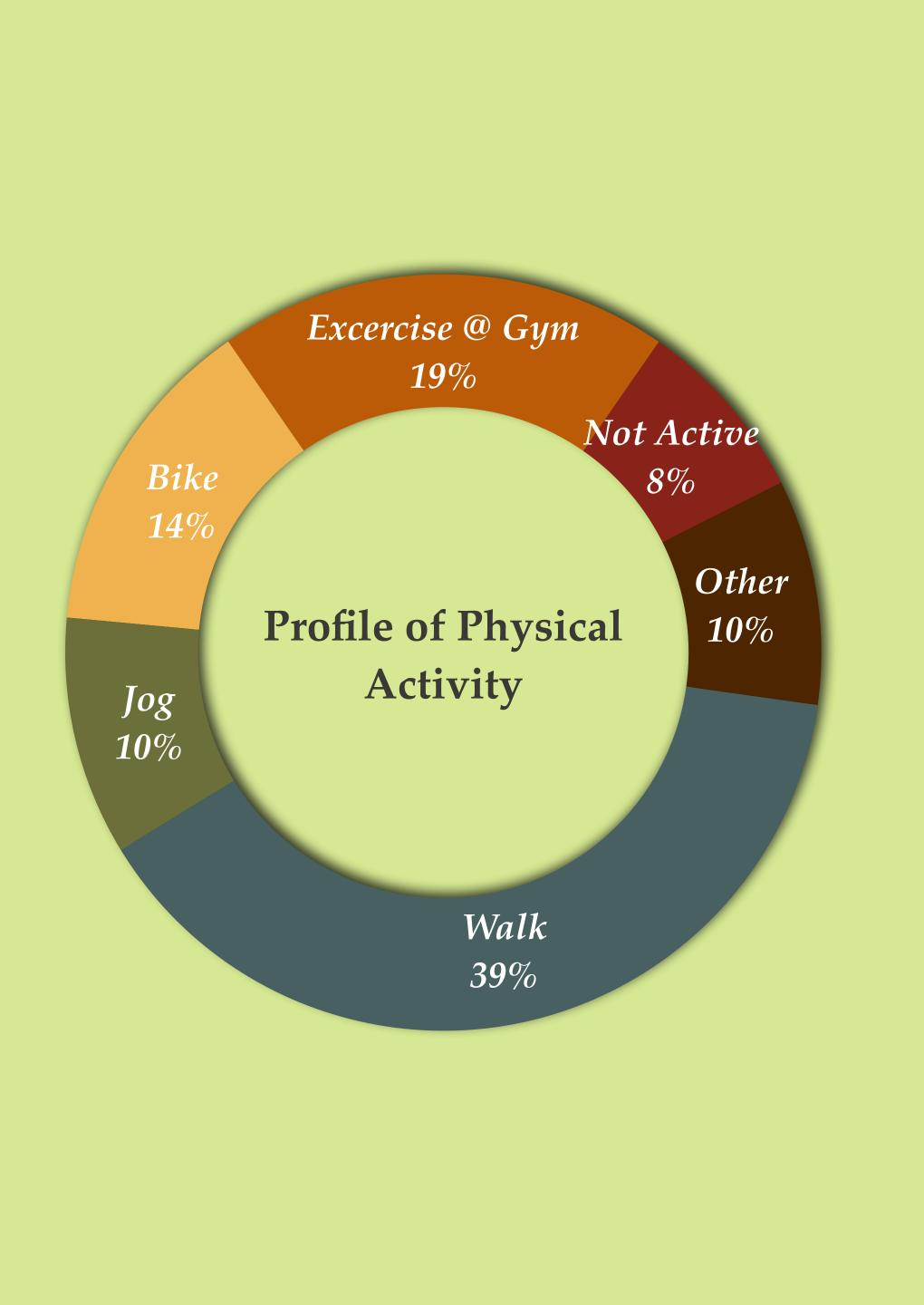
Yes 50%

> Access to Fresh & Nutritious Food Within Walking Distance

No 37%

Don't Know 12%

Community Survey





Health Issues

- Obesity
- Diabetes
- Mental health
- Personal hygiene (homes & restaurants)



Causes of Health Issues

Too much screen time on phone or

computer — sedentary lifestyle increases

risk for obesity

- Access to fresh food
- Healthy food is expensive
- Lack of income to purchase healthy food
- Lack of health education
- · Limited access to health resources
- Lack of education on nutrition
- Lack of physical activity
- Lack of access to health providers
- Lack of health affordable insurance
- Easy access and visibility to cheap fast food
- Offer incentives to vendors that offer

healthy choices



Health Challenges

1. Obesity

2. Social Connectedness

3. Poverty

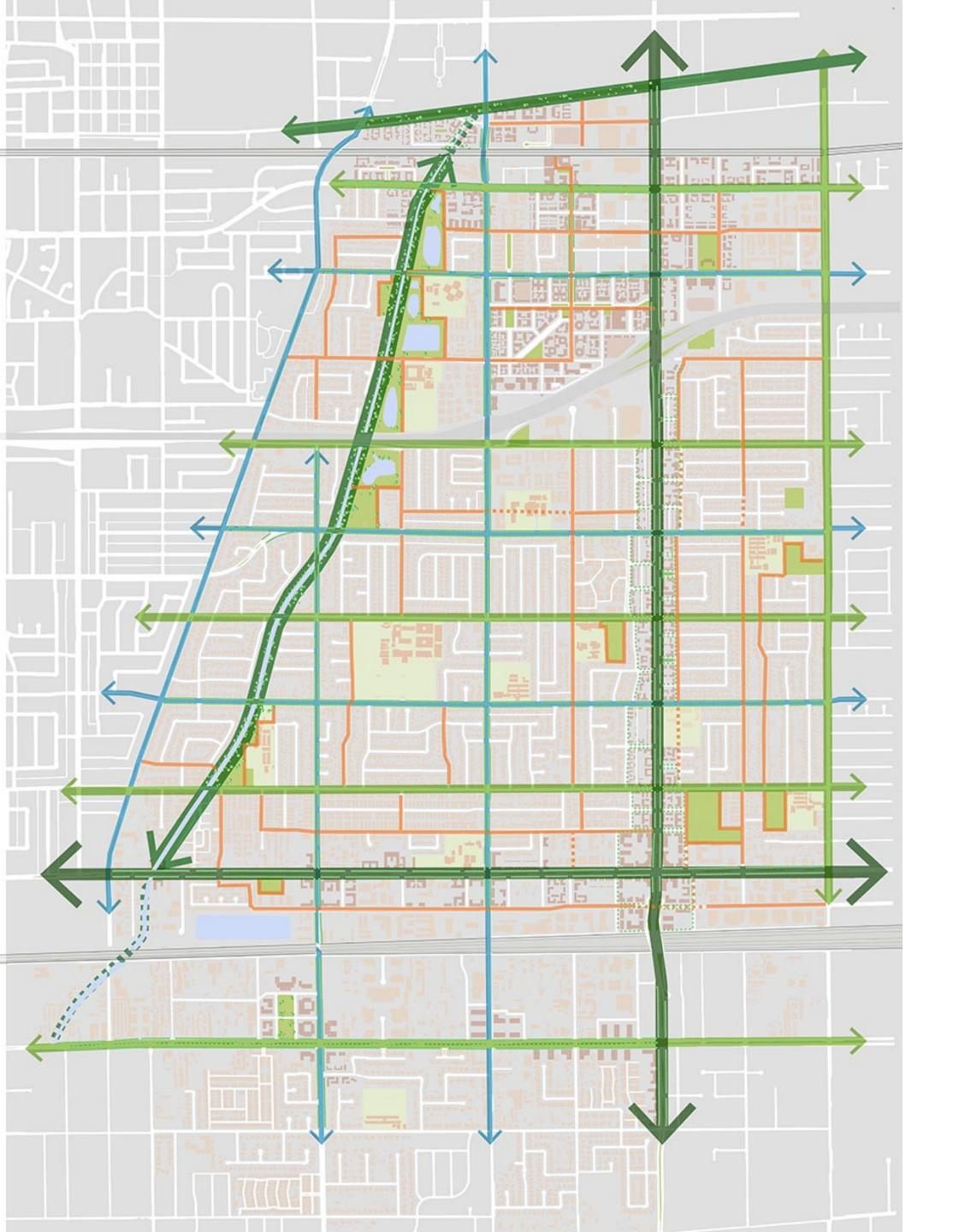
4. Mental Health

Root causes

- Economic
- Education
- Health care
- Natural/Built environment







Green Infrastructure

GREENWAYS Reinforces Trail Network

GATEWAY GREEN CORRIDORS

Maximize green opportunities along commercial corridors

NEIGHBORHOOD CONNECTORS

Focus on planting strategies that maximize shade for pedestrians and encourage traffic calming for vehicles

ACTIVE + COOL CORRIDORS


Use similar strategies to Neighborhood Connector Streets, with the addition of planted buffers to separate cyclists from vehicles on these bike-friendly streets


QUIET STREETS / PASEOS

Shade strategies focus on increasing the appeal of pedestrian circulation

	LANDSCAPE + MATERIAL TREATMENTS			PROGRAM						
	COOLING	STORMWATER CAPTURE PLANTINGS	BOLD ACCENTS	ACTIVE PROGRAM	PASSIVE PROGRAM	PART-TIME PROGRAM	PUBLIC ART	TRAFFIC CAL		
GREENWAYS + PARKS								0		
GATEWAY GREEN CORRIDORS					0					
NEIGHBORHOOD CONNECTORS			0	0	0	0	0			
ACTIVE + COOL CORRIDORS			0	0	0		0			
QUIET STREETS/ PASEOS			0	0	0		0			
EXAMPLES	SHADE TREES COOL PAVING SHADE STRUCTURES	PLANTED BULB-OUTS RAIN GARDENS BIOFILTRATION STRIPS	FLOWERING TREES + SHRUBS SPECIAL PAVING TREATMENTS DECORATIVE CROSSWALKS PLAZAS	PLAYGROUNDS OUTDOOR FITNESS EQUIPMENT PARKLETS COMMUNITY GARDEN BIKE FIX-IT STATION DOG PARK	SPORTS FIELD	FARMER'S MARKET PLAY STREET OPEN STREET EVENT OUTDOOR MOVIE	MURALS SCULPTURES GATEWAY SIGNAGE	MID-BLOC CROSSING REMOVABI PLANTER RAISED CROSS BULB OUT		





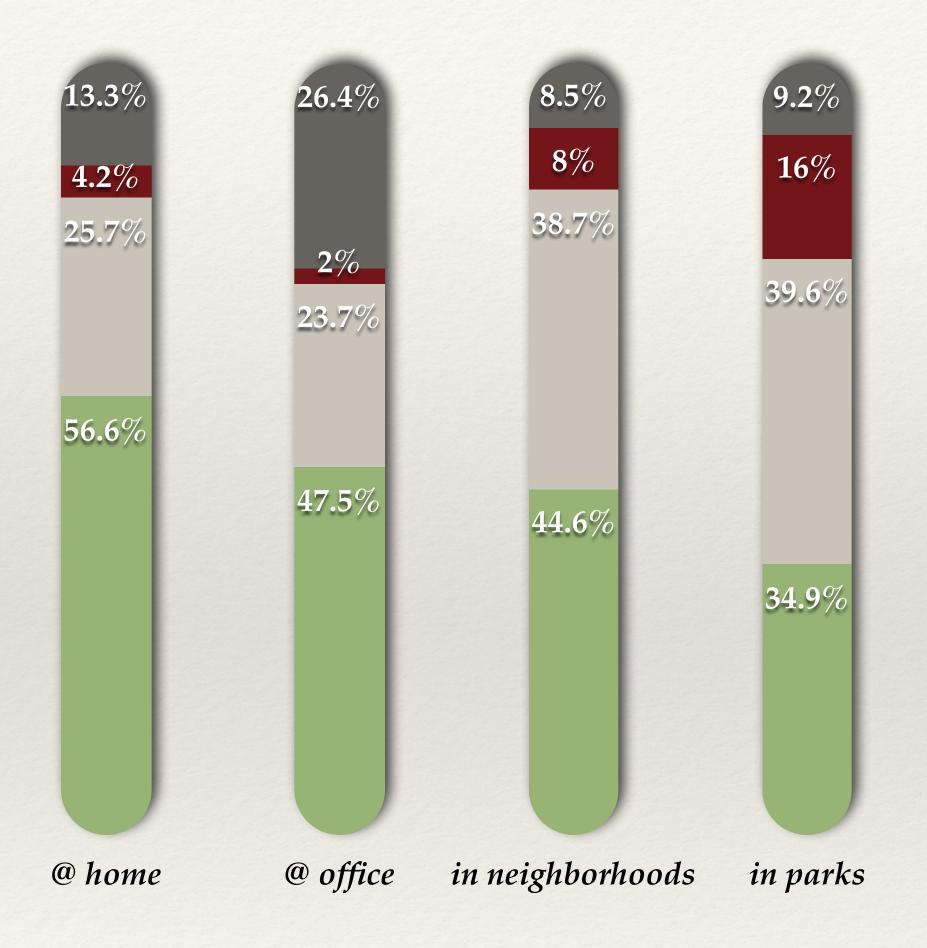








Community Survey



Don't Know Unsafe Neutral Safe

Community Feedback

from 1-31-19 Focus Group Mtg

List of unsafe conditions

expressed by the community

- Areas with graffiti •
- Lack of lighting in residential areas, shopping • centers, southern Montclair, & alleys
- Inadequate lighting at crosswalks •
- Parking on street makes certain people feel • unsafe
- Interacting with erratic drug-addicts and some • homeless people
- Feel unsafe at certain locations such as • check cashing, liquor store, pawnshop, 99
- cents store •
- Perception of gang presence •
- Perception of drug and theft activities •
- Need more police patrolling and presence • around schools





Design a Safe City

- 1. Incorporate natural surveillance principles.
- Emphasize & prioritize
 pedestrian-scale lighting in targeted areas.
- 3. Reduce opportunities for
 criminal activity through
 physical design standards,
 recreation opportunities,
 educational programs, &
 counseling services.



What's next?

Draft Chapter of Our Healthy, Natural, & Safe Community for:

- General Plan &
- AHMUD Specific Plan

Focus Group Mtgs:

- September 26: Active & Creative Community
- October 10: CORE (Well Planned & Accessible Community)

Joint Mtg w/City Council & Planning Commission (tentative January 2020)

